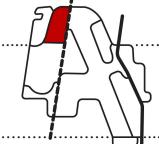


# **Downsview West District**

**Community Engagement #2** 

January 23, 2023



# Outline

- About the Downsview West Engagement Process
- Setting the Stage for Change: Delivering on the Framework Plan
- Creating a Structure, Ideas of Places & Shaping the Future
- Q&A and Discussion
- Next Steps / How to Stay Involved

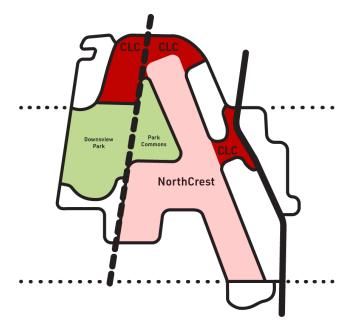
# **Canada Lands & Our Commitment**



Canada Lands Company Société immobilière du Canada **Canada Lands Company ("Canada Lands")** is a selffinancing federal Crown corporation that specializes in real estate, development and attractions management.

Canada Lands is responsible for over 500 acres of land in Downsview, of which 150 acres is part of the Framework Plan lands and 291 acres consists of passive park and active commons.

We are committed to delivering on the Framework Plan vision, building on Downsview West's legacy, and investing in the community, while listening to and collaborating with all interested parties.

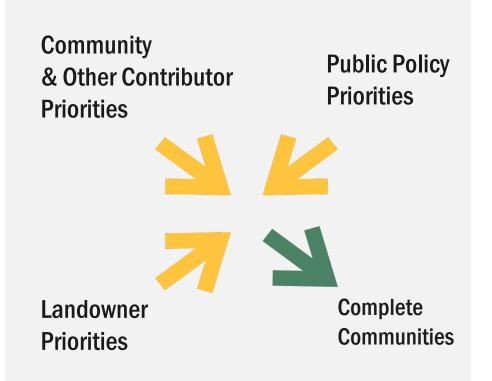


# **Community Engagement Principles**

To ensure the District Plan serves the future communities of Downsview West, CLC is committed to continuing meaningful engagement with local communities, Indigenous rights-holders and other interested groups to create a place where everyone can live, work, play and learn.

To that end, we have established the following engagement principles:

- **Start early** and **build on** established feedback, relationships, and credibility
- Share **clear information** that builds **awareness** and **excitement** about the process
- Create **opportunities** for a **diverse** range of **local** perspectives
- Bring an **equity lens**, reaching audiences who are under-represented and/or are affected by development
- Demonstrate **commitments** to **allyship** and **advance reconciliation** with rights-holders and Indigenous peoples



# **Engagement to Date - Activities & Audiences**

October 2022 - September 2023

#### **Pre-engagement Conversations**

Conversations with local community groups

#### **Public Engagement**

- Virtual Community Meeting
- Open House Sessions
- Community Pop-Ups

#### **Indigenous Engagement**

- Conversations with three rights-holding First Nations, and local Métis Council
- Indigenous Community Sharing Meeting

#### **Youth-led Engagement**

• 4 local youth hired to engage their peers about the Downsview West District

#### African, Caribbean, and Black Communities Engagement

• Meeting with members of ACB communities

#### **Other Feedback & Updates**

- Feedback received online and by mail
- Bulletins shared with project updates

## Engagement materials and reports are available online at <u>www.westdownsviewouest.ca</u>







# Last time we heard from the community:

Supporting more transportation options to help people get around and connect to the new GO and TTC stations.

Provide a variety affordable places to live, shop and employment and training opportunities that support local businesses.

More east-west connections are needed across the rail line. Consider safety, cost, environmental impacts of going through 40 Carl Hall Rd.

40 Carl Hall Road is important to support the local community and define the District. Interest in a Community Hub with arts and culture space.

Connecting this District to Downsview Park, the Woodlot, and other green spaces in the area.

Excitement for what Downsview West can become and making use of the space.

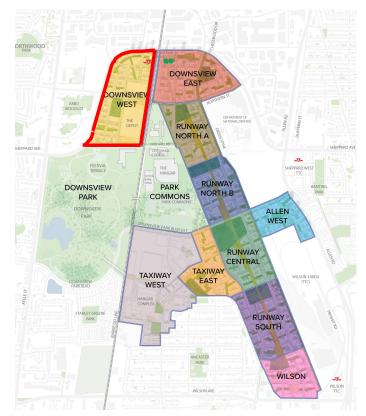
Equity and inclusion need to be an essential part of the process to ensure the future neighbourhood is welcoming to all. Interest in mixed-use retail that provides a place for people to shop, gather, and connect.

Desire for open spaces and green places for people to experience nature and connect with one another, to grow and buy affordable food.

Process should include engagement and planning with First Nations rightsholders and urban Indigenous populations.

# Setting the Stage for Change: Delivering on the Framework Plan

# The Downsview West District Plan will implement the Vision and Six Guiding Principles of the Framework Plan





Cultivating "City-Nature"



Honouring the Uniqueness of the Place and its People



Establishing Complete Connected Communities



Connecting People & Places

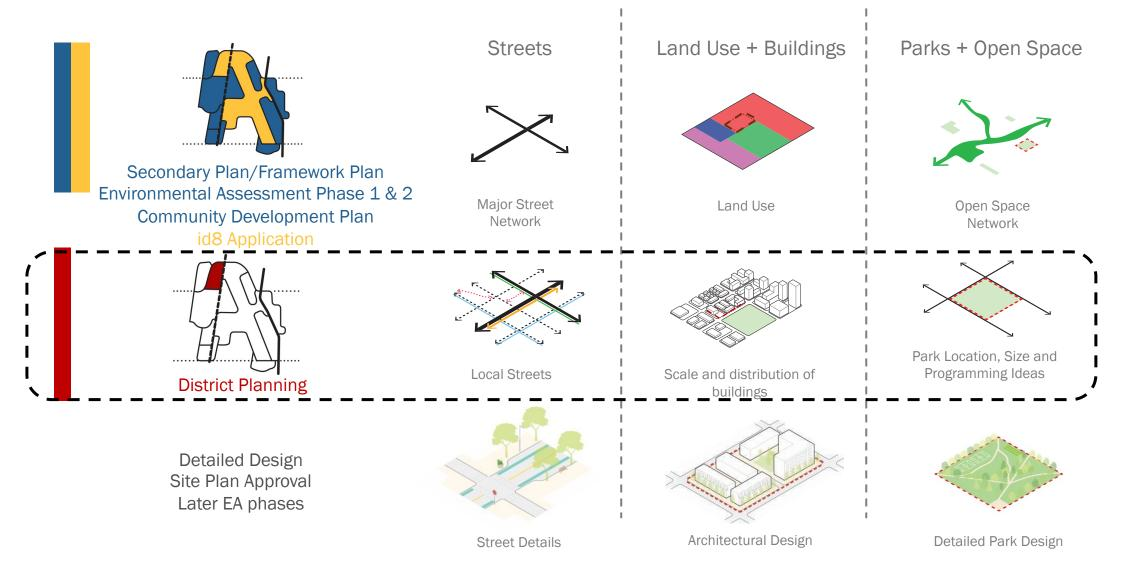


Achieving Inherent Sustainability & Resilience

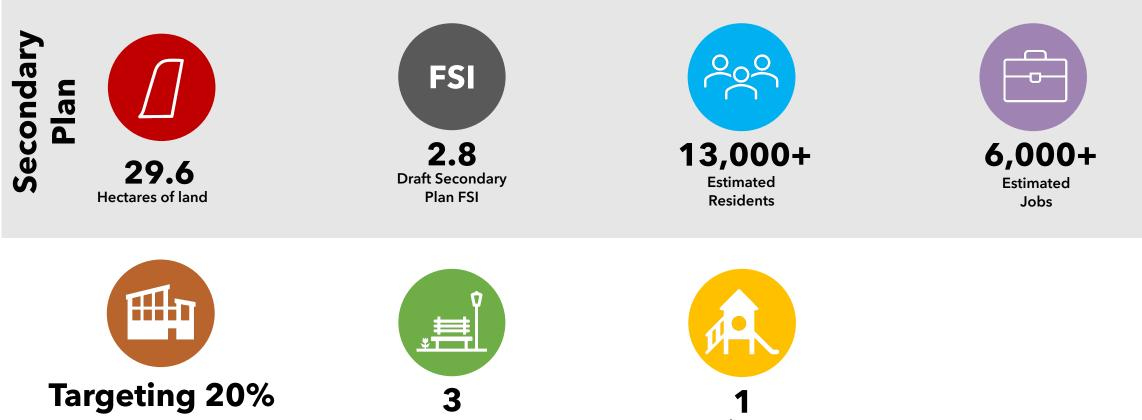


Embedding Equity & Accessibility

# What are the Planning Stages?



# **Downsview West District Overview**



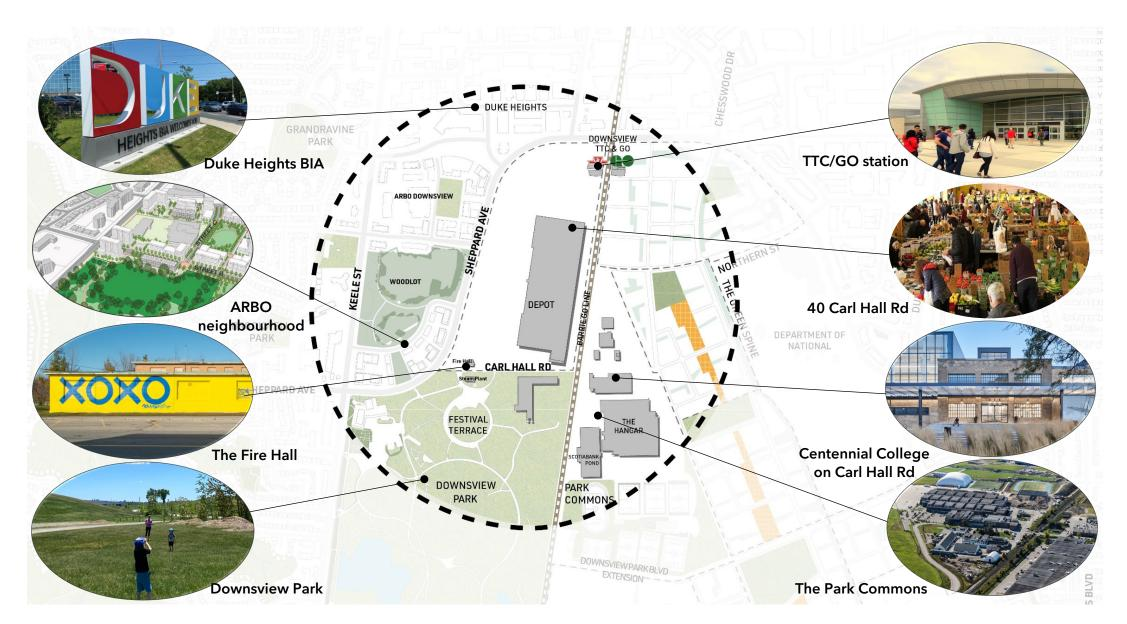
Affordable Housing

New Parks

**New Elementary** School



## **A Place of Great Opportunities with Diverse Assets**



# Big ideas start to create a structure for the lands...

Existing

**E-W Boulevard** 

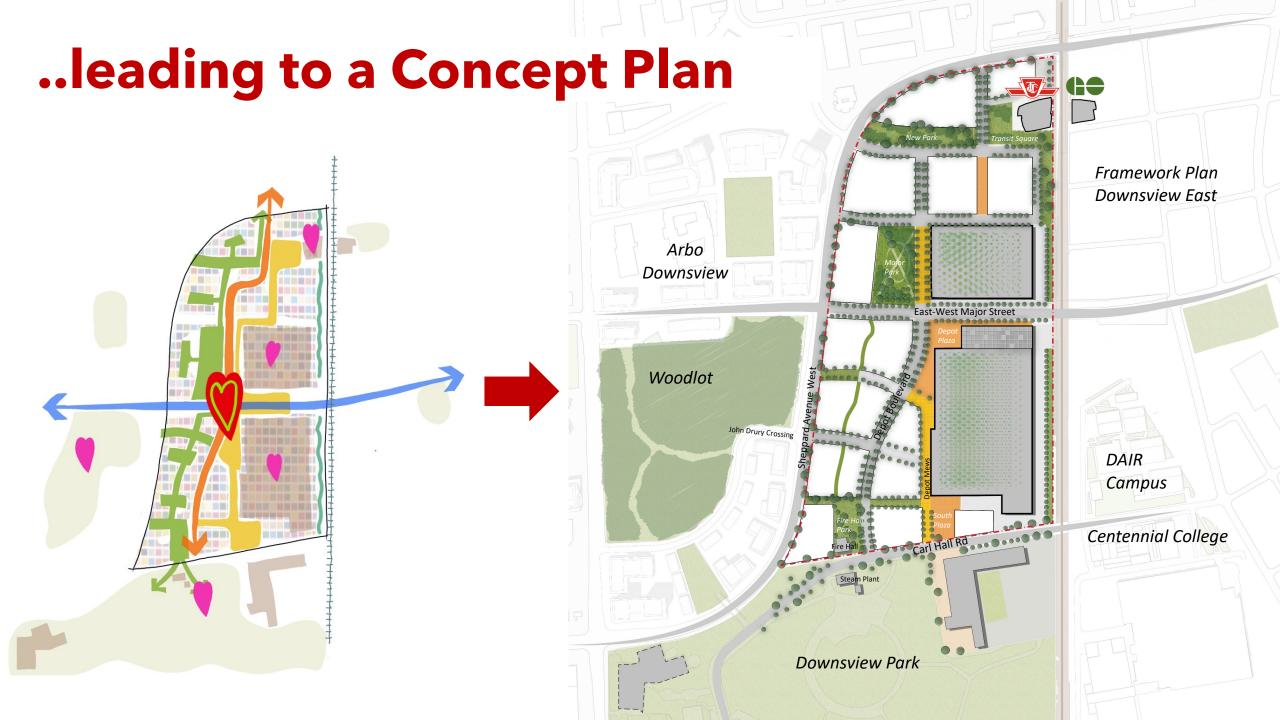
**N-S Boulevard** 

Heart

**Fine Grain** 

**Mix of Uses** 







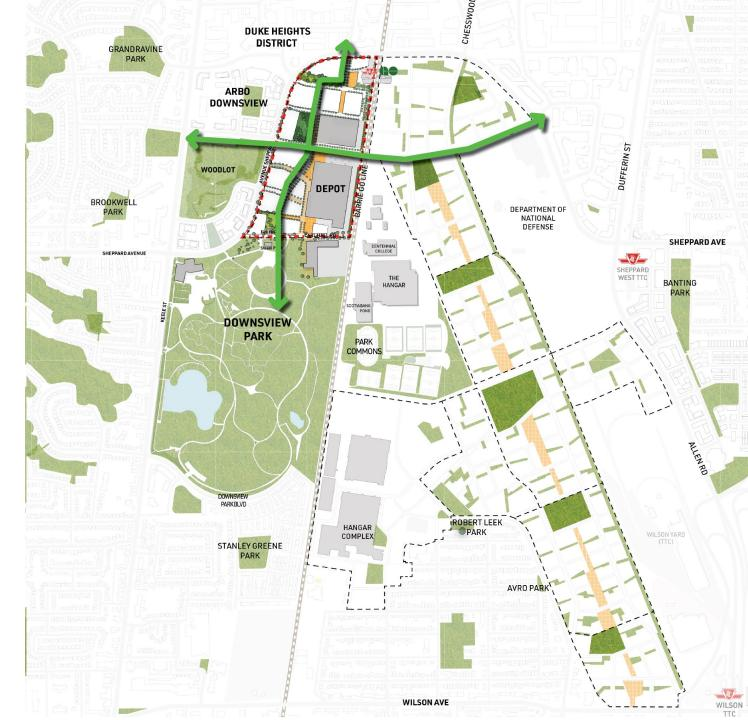
# **City Nature: Connecting to the Bigger Picture**



Richmond Park Competition Entry, PMA/SLA, Toronto




Paseo de St. Joan, Barcelona, Spain



## **Nature Typologies**

- All open spaces can support local habitat, biodiversity and stormwater management in a manner that responds to their role in the District.
- Even hardscape/plazas and areas that will be designed for more activity can include nature to support local species.

### **Key Species Habitats**





## An Interconnected Public Realm

In total the District includes approximately ~**3.6 ha** (**9 acres**) of new public parks and open spaces

- ~0.83 ha Major Park
  - ~2.1ha of other public open spaces
- ~0.77 ha of Greenways/Biodiversity corridor

### Courtyard Commons



Pimisi Station rendering, Ottawa

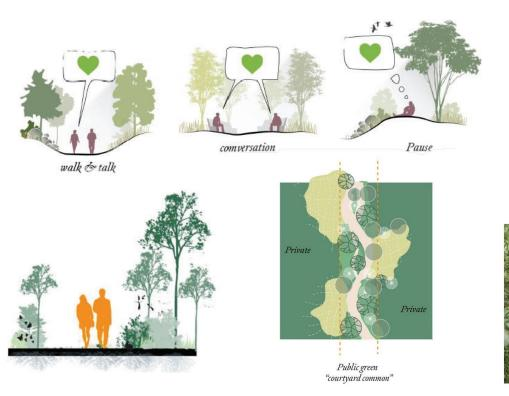
Pangishimo Park, Ottawa



## **Courtyard Commons**

- Inspired by Toronto's rear lanes a neighbourhood meeting place and a local connection
- Publicly accessible car-free mid-block connection (aka a *greenway*)
- Alternative experience from bustle of Depot Boulevard or Mews
- Supports City Nature







connections

## **Getting around the District** Street Network

- Mobility plans focus on walking, cycling and transit.
- East-West Major Street is a critical structuring element determined through Environmental Assessment process (Update Downsview)
- New local streets provide connectivity within the District and to neighbouring areas
- Green infrastructure and beautiful streetscaping are included to bring "City Nature" to Downsview West.

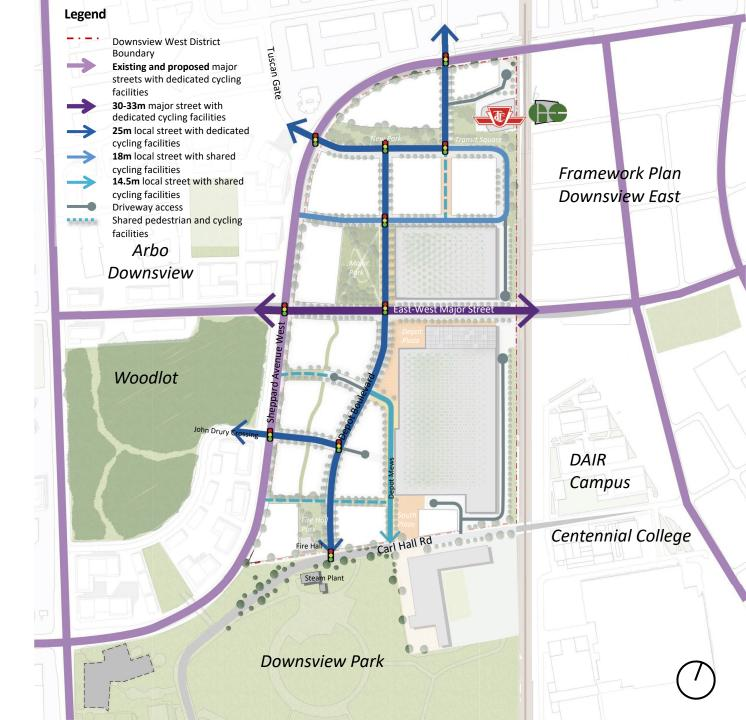
#### **Featured Streets:**

#### Depot Boulevard (main north-south street):

- Optimal spacing between traffic signals
- Organic curved shape creates interesting blocks and introduces a contrast to the dominant straight façade of the Depot

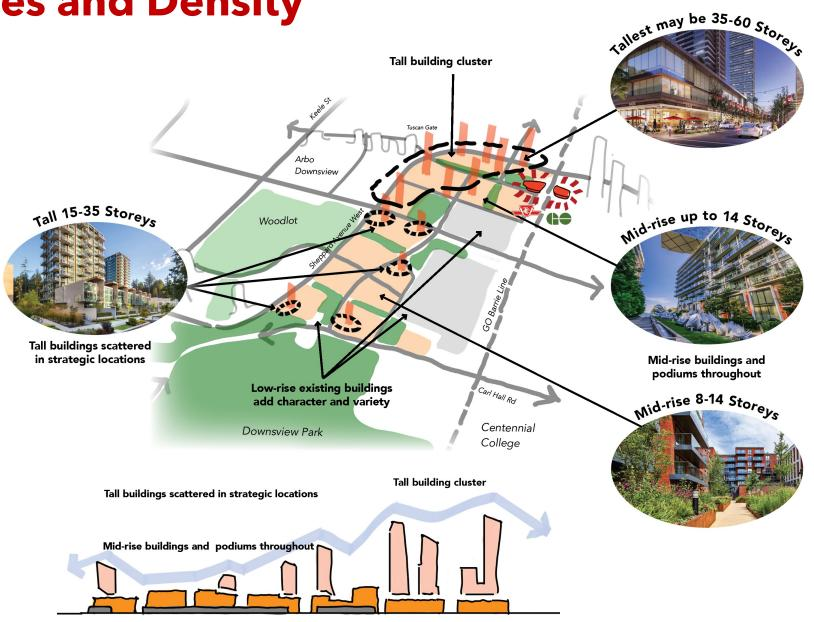
#### **Depot Mews:**

- A special, narrow pedestrian-focused street
- A hub of activity with spill-out spaces and creates placemaking opportunities to activate the Depot



## **Built Form, Typologies and Density**

- Density for the District is set by Downsview Secondary Plan (2.8 FSI)
- Built form and scale will vary across the District with taller buildings closer to the transit station and midrise buildings elsewhere.
- Transition in scale towards the Depot and Downsview Park.
- Smaller tall buildings to be located in strategic locations creating visual landmarks.
- Repurposed low-rise existing buildings bring historic character alongside the new construction.



Low-scale existing buildings add variety and character

## **District Character Areas**

The four character areas that will make up Downsview West are :

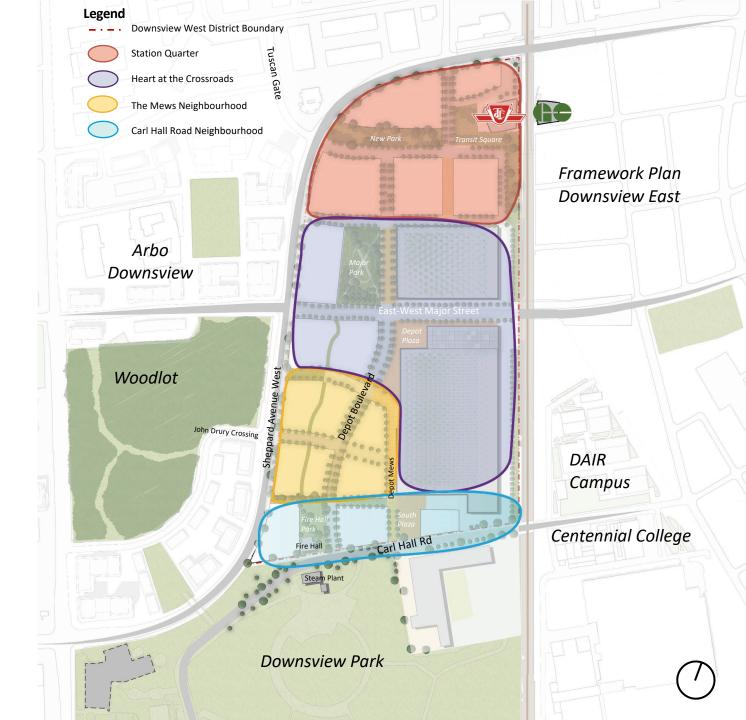
### Station Quarter:

Transit-focused Live-Work Neighbourhood

### • Heart at the Crossroads:

Community crossroads including the Depot (40 Carl Hall Rd)

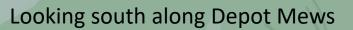
- The Mews Neighbourhood: Comfortably Scaled Neighbourhood
- **Carl Hall Road Neighbourhood:** Neighbourhood activating Park edge and embracing Carl Hall Road uses











T

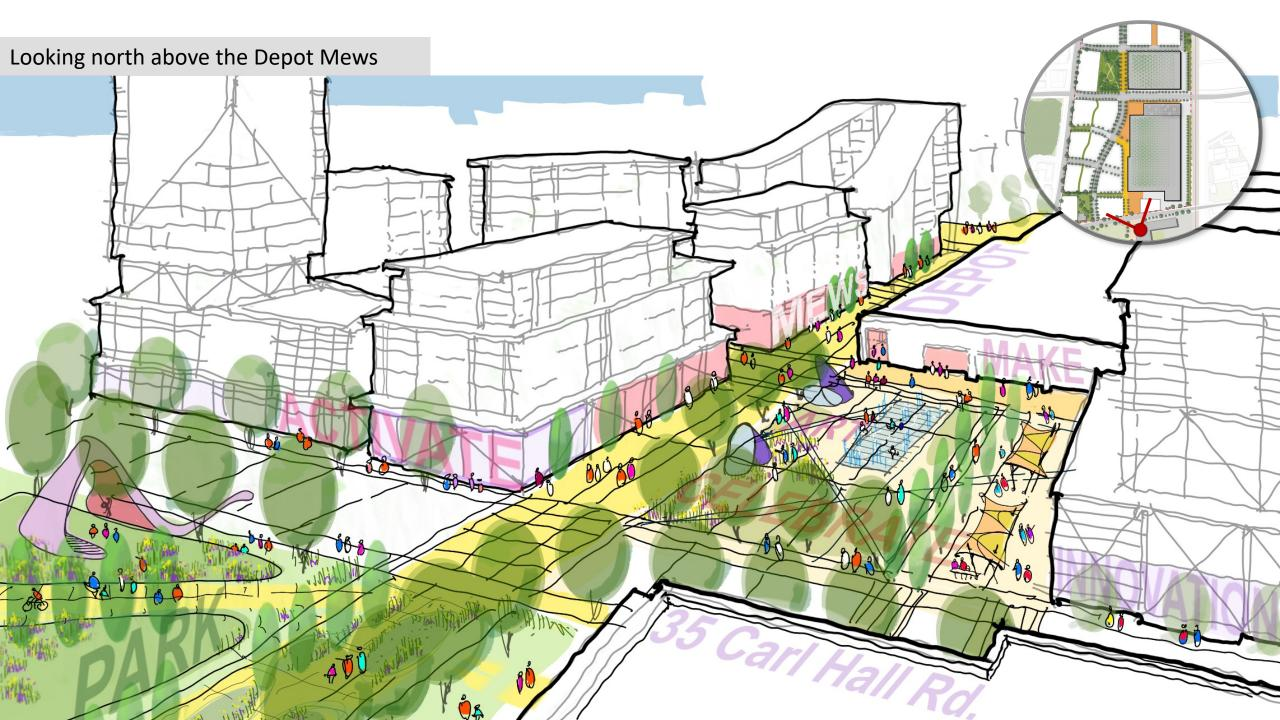
U

10-01-0 011000

A

P







# **Indigenous Placekeeping**

- Explore opportunities for new spaces, and places to express Indigenous cultures, including gathering areas, public art, spaces that support language development
- Emerging ideas:
  - Planting palate of Indigenous plants and medicines
  - Open space concepts based on opportunities to reflect Indigenous teachings and support social and cultural gatherings
  - Naming opportunities
  - Public art
- Integration of Indigeneity throughout the District



Treaty Table in Downsview Park, Toronto

Gibraltar Weekend Market, London Ontario

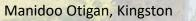
Sheguiandah First Nation Community Court, Manitoulin Island

# **Sustainability and Low Carbon**

- Demonstrating Indigenous principles of embracing natural systems including concerns for wildlife, habitat and consideration for Mother Earth
- Integrating Green Infrastructure (GI) in street rights-of-way, the Parks and on development sites
- Targeting the highest levels of the Toronto Green Standard
- Electrification of all new heating and cooling
- Implementation of City Nature concept, allowing nature to flourish within a vibrant urban environment
- Reuse of existing buildings



South Eveleigh Native Rooftop Farm by Yerrabingin, Australia





Canary District, Toronto

## Supporting Community Cohesion and Employment Opportunity

- Supporting a range of commercial spaces, including micro retail, social enterprises, and food production, with emphasis on Black and Indigenous communities
- Spaces for community service providers, school(s), arts and culture organizations, and daycare(s)
- Most non-residential uses within the Depot, along the north-south road and near the transit station



Artist rendering of the Indigenous Centre for Innovation & Entrepreneurship, Toronto (Brook McIlroy)



Market inside 40 Carl Hall Road building



# **Housing and Amenities**

- Providing a range of unit types and tenure, targeting 20% affordable housing
- New elementary school (TDSB)
- Additional community services and facilities to be identified per City input (ex. Daycare)



Sarnia Supportive Housing Complex & Friendship Centre

Nesika Illahee Affordable Housing, Portland



Canary District, Toronto

Artist rendering of front yard design for the Alexandra Park Revitalization, Toronto courtesy of SvN

# **Downsview West District:**

## Connecting nature, culture and community





# We Want to Hear from You

Thinking about the id8 Framework Plan Vision and six Guiding Principles that the Downsview West District Plan will help implement:

- 1. What do you particularly like about the ideas presented in the concept plan and four neighbourhoods?
- 2. Is there anything you would suggest changing in the emerging ideas?
- 3. Is there anything missing from the emerging ideas? If so, what would you suggest adding?
- 4. What are some opportunities or ideas the Team should consider as more of the details for the District are developed including open spaces, buildings, streets, uses etc.

Next Steps / How to Stay Involved

# Where We Are Now



#### **Connected Downsview Processes**



# Many Ways To Stay In Touch & Participate



### **Feedback form**

Complete feedback form online or by mail to share additional feedback



### Website

Visit the project website to review materials, sign-up for updates, and more

www.westdownsviewouest.ca

### Panels at Downsview Hub

Stop by to see the display boards and leave comments in the hub.

January 18<sup>th</sup> & January 22<sup>nd</sup> – 26<sup>th</sup> 9 a.m. – 5 p.m.



### E-mail

Email Canada Lands

westdownsviewouest@clc-sic.ca

### **Independent Facilitation Team**

Contact Matthew from Third Party Public Email: <u>matthew@thirdpartybpublic.ca</u> Phone: 416-572-4365